

HILLGROVE RESOURCES



-

UNCOVERING A NEW COPPER-GOLD PROVINCE AT KANMANTOO

PETER ROLLEY IIIII CHIEF GEOLOGIST 17 OCTOBER 2018

HILLGROVE IMPORTANT NOTICE RESOURCES DISCLAIMER STATEMENT



No representation or warranty is or will be made by any person (including Hillgrove Resources Limited ACN 004 297 116 ("Hillgrove", "HGO", or the "Company") and its officers, directors, employees, advisers and agents) in relation to the accuracy or completeness of all or part of this document (the "Document"), or the accuracy, likelihood of achievement or reasonableness of any forecasts, prospects or returns contained in, or implied by, this Document or any part of it. This Document includes information derived from third party sources that has not been independently verified.

This Document contains certain forward-looking statements with respect to the financial condition, results of operations and business of Hillgrove and certain plans and objectives of the management of Hillgrove. Forward-looking statements can generally be identified by the use of words such as 'project', 'foresee', 'plan', 'expect', 'aim', 'intend', 'anticipate', 'believe', 'estimate', 'may', 'should', 'will' or similar expressions. Indications of, and guidance on, production targets, targeted output, mine development or timelines, exploration or expansion timelines, infrastructure alternatives and financial position and performance are also forwardlooking statements. Any forecast or other forward-looking statement contained in this Document involves known and unknown risks and uncertainties and may involve significant elements of subjective judgment and assumptions as to future events which may or may not be correct. Such forward-looking statements are not guarantees of future performance and involve known and unknown risks, uncertainties and other factors, many of which are beyond the control of Hillgrove, and may cause actual results to differ materially from those expressed or implied in such statements. There can be no assurance that actual outcomes will not differ materially from these statements.

Various factors may cause actual results or performance to differ materially. These include without limitation the following: risks specific to Hillgrove's operations; credit risk; levels of supply and demand and market prices; legislation or regulations throughout the world that affect Hillgrove's business; insurance expenses; the risk of an adverse decision or other outcome relating to governmental investigations; class actions or other claims; growth in costs and expenses; and risk of adverse or unanticipated market, financial or political developments (including without limitation in relation to commodity markets).

You are cautioned not to place undue reliance on forward-looking statements. These forward-looking statements are based on information available to us as of the date of this Document. Except as required by law or regulation (including the ASX Listing Rules) we undertake no obligation to update these forward-looking statements.

This Document is provided for informational purposes only and is subject to change without notice. Subject to any obligations under applicable laws, regulations or securities exchange listing rules, Hillgrove disclaims any obligation or undertaking to release any updates or revisions to this Document to reflect any change in expectations or assumptions. Nothing in this Document should be interpreted to mean that future earnings per share of Hillgrove will necessarily match or exceed its historical published earnings per share, or that there has been no change in the affairs of Hillgrove since the date of this Document.

Nothing contained in this Document constitutes investment, legal, tax or other advice. The information in this Document does not take into account the investment objectives, financial situation or particular needs of any recipient. Before making an investment decision, each recipient of this Document should make its own assessment and take independent professional advice in relation to this Document and any action taken on the basis of this Document.

All currency referred to is Australian dollars (\$) unless otherwise indicated (e.g. US\$).





11 m

Competent Person's Statement

The information in this release that relates to the 2016 Mineral Resource Estimate for Giant is based upon information compiled by Mr Peter Rolley, who is a Member of The Australian Institute of Geoscientists. Mr Rolley is a full-time employee of Hillgrove Resources Limited and has sufficient experience relevant to the styles of mineralisation and type of deposit under consideration to qualify as a Competent Person as defined in the 2012 Edition of the 'Australasian Code for Reporting of Exploration Results, Mineral Resources and Ore Reserves (JORC Code)'. Mr Rolley has consented to the inclusion in the release of the matters based on their information in the form and context in which it appears.

The information in this release that relates to the 2013 Mineral Resource not including Giant is based upon information compiled by Ms Michaela Wright, who is a Member of The Australasian Institute of Mining and Metallurgy. Ms Wright is a former full-time employee of Hillgrove Resources Limited and has sufficient experience relevant to the styles of mineralisation and type of deposit under consideration to qualify as a Competent Person as defined in the 2012 Edition of the 'Australasian Code for Reporting of Exploration Results, Mineral Resources and Ore Reserves (JORC Code)'. Ms Wright has consented to the inclusion in the release of the matters based on their information in the form and context in which it appears.

The information in this release that relates to Ore Reserves is based upon information compiled by Mr Lachlan Wallace, who is a Member of The Australasian Institute of Mining and Metallurgy. Mr Wallace is a full-time employee of Hillgrove Resources Limited and has sufficient experience relevant to the styles of mineralisation and type of deposit under consideration to qualify as a Competent Person as defined in the 2012 Edition of the 'Australasian Code for Reporting of Exploration Results, Mineral Resources and Ore Reserves (JORC Code)'. Mr Wallace has consented to the inclusion in the release of the matters based on their information in the form and context in which it appears.

The information in this release that relates to Exploration Results is based on information compiled by Mr Peter Rolley, who is a Member of The Australian Institute of Geoscientists. Mr Rolley is a full-time employee of Hillgrove Resources Limited and has sufficient experience relevant to the styles of mineralisation and type of deposit under consideration to qualify as a Competent Person as defined in the 2012 Edition of the 'Australasian Code for Reporting of Exploration Results, Mineral Resources and Ore Reserves (JORC Code)'. Mr Rolley has consented to the inclusion in the release of the matters based on their information in the form and context in which it appears.

Exploration Results Here-In

All exploration drill results, soil sampling images, and rock chip results have previously been reported to the ASX

by Competent Person at the time.

The results reported herein are reported in the form and context of the original ASX releases of 15 May 2015, 18 Oct 2016, 25 May 2017, 20 Oct 2017.

HILLGROVE UNCOVERING A NEW COPPER-GOLD PROVINCE CONTENTS







HILLGROVE KANMANTOO – THE ASSET RESOURCES LOCATION



Hillgrove Resources Ltd (ASX:HGO) operates the Kanmantoo Copper-Gold Open Pit in the south-east of South Australia.

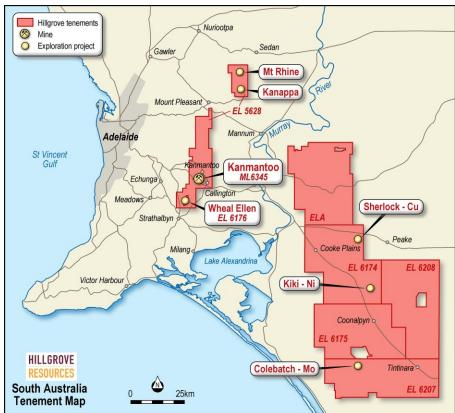
Located approx. 55kms from Adelaide

Grid power, water on site

Local labour force – no FIFO Camp/Travel

Awards for Community Consultation

Leader in Environmental Rehabilitation practises



KEY TAKEAWAYS

- Infrastructure fully operational and permitted
- Ideal location for services and on-site labour

For more info, Refer to HGO's Annual Report of 15 March 2018



HILLGROVE KANMANTOO – THE ASSET RESOURCES THE MINE



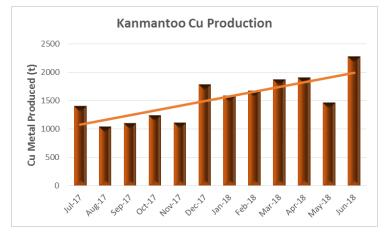
Strong revenue with increasing Cu MetalLast Half C1 cash costsA\$2.63/lb CuRealised Copper priceA\$4.08/lb Cu

Open pit to conclude in Q2 2019

Processing stockpiles to conclude Q3 2020

Assets include:

- Open Pit Shell
- Haul Road to ultimate depth of 350m
- Tailings Facility
- Processing Plant Mill cost A\$8.57/t
- Tenement Holdings with
 - Cu-Au mineralised systems





KEY TAKEAWAYS

- Generating strong cash flows
- Entering Growth Phase utilising current assets

For more info, Refer to HGO's releases 31 July 2018 & 23 August 2018



HILLGROVE KANMANTOO – THE ASSET THE PUMPED HYDRO ENERGY STORAGE



The Pit Shell at end of Mine Life is an Asset

Looking to convert it to income as a PHES

HGO has no desire to become an energy generator and is

- Seeking a partner to take forward
- Open to buy out, or revenue royalty

Formal sale process is underway



Either the pit shell generates income as a PHES scheme, OR Its Haul Road is a pseudo-decline to 350m for Cu-Au underground production

KEY TAKEAWAYS

- Multiple options to convert assets to Company transforming businesses
- PHES scheme is an outstanding opportunity for a sustainable future for the mine site

For more info, Refer to HGO's ASX release 21 March 2018 Kanmantoo Pumped Hydro

HILLGROVE KANMANTOO – THE ASSET RESOURCES THE GEOLOGY



The Kanmantoo Mine extracts

- copper-gold-silver
- from a series of structurally controlled
- shears, lodes and breccias

Original host rocks are greywackes, siltstones, sandstones

Cu lode alteration is garnet, chlorite, staurolite

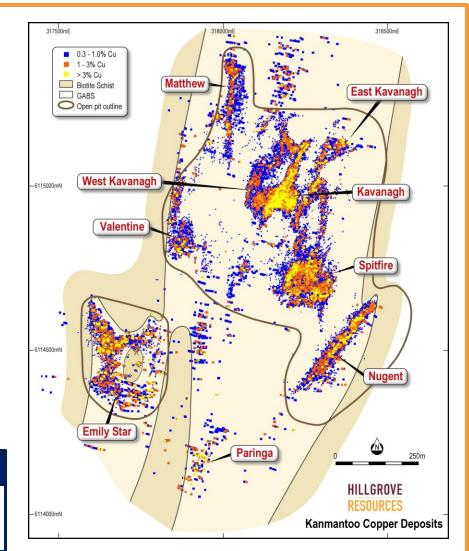
Zone alteration is chlorite, garnet, and alusite

Gold grades vary between the lodes from

- Lowest grades at West Kavanagh
- Highest grade at Spitfire (5m @ 32g/t Au)
- Most consistent grade at Nugent (12m @ 7.9g/t Au, 2.2% Cu)

KEY TAKEAWAYS

Structural control of mineralisation



8





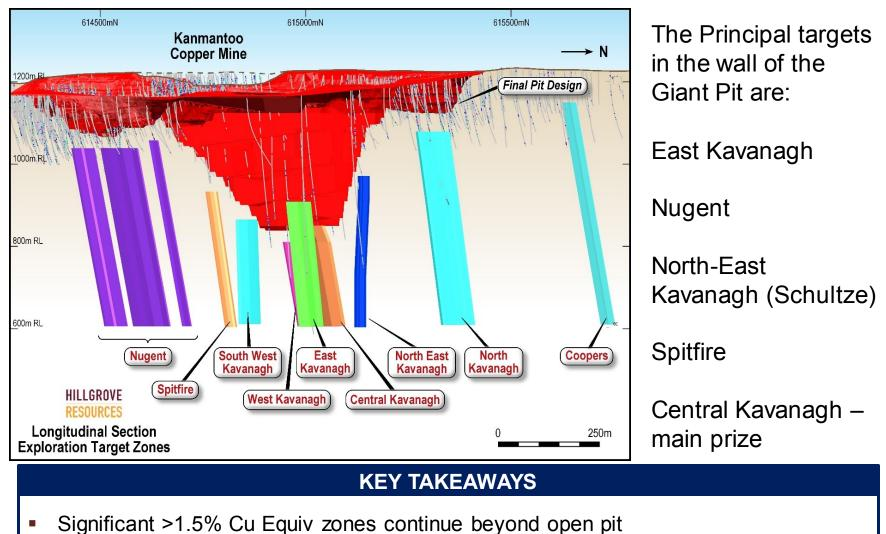
2. EXPLORATION UNDER & NEAR MINE

UTILISING EXISTING DATA AND KNOWLEDGE TO IDENTIFY NEW CU-AU TARGETS



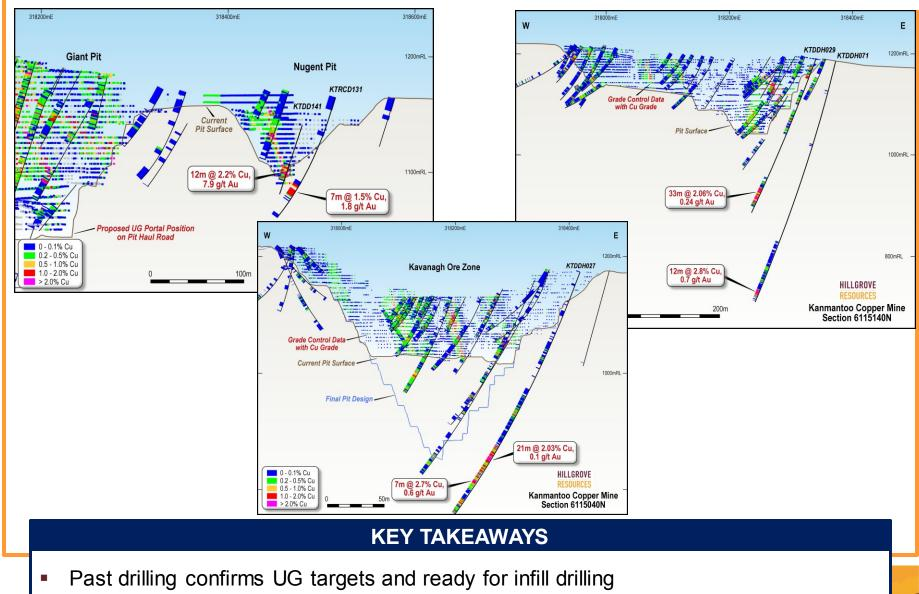
HILLGROVE UNDER MINE EXPLORATION RESOURCES KANMANTOO UG – PART OF A LARGE STRUCTURAL SYSTEM





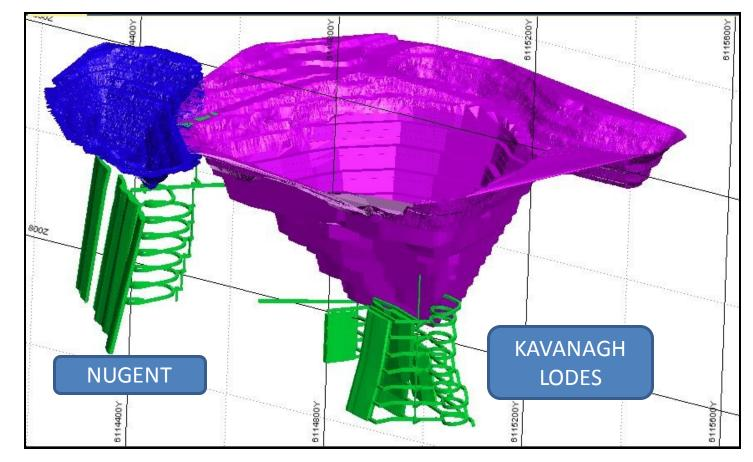
HILLGROVE UNDER MINE EXPLORATION RESOURCES DRILL HOLE TARGETS





HILLGROVE UNDER MINE EXPLORATION RESOURCES CONCEPTUAL UNDERGROUND DEVELOPMENT





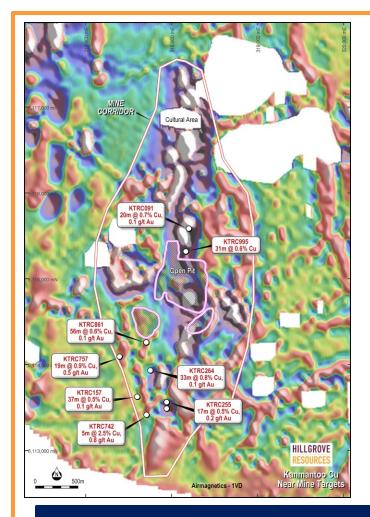
UG access from Giant Pit to Nugent Lodes now Permitted.

KEY TAKEAWAYS

Value of PHES versus Kavanagh Underground is being evaluated

HILLGROVE
RESOURCESNEAR MINE EXPLORATION PROJECTS
NO SYSTEMATIC EXPLORATION SINCE 2008





The Mine Corridor has not seen any systematic exploration since 2008 when the focus was on permitting the Kanmantoo open pit operations

The Mine Corridor is ~5kms long AND clearly a large alteration and structural footprint

Significant drill intercepts have not been followed up, including

KTRC742 5m @ 2.5% Cu, 0.8g/t Au KTRC757 19m @ 0.9% Cu, 0.5g/t Au KTRC264 33m @ 0.8% Cu, 0.1g/t Au KTRC255 17m @ 0.5% Cu, 0.2g/t Au

KEY TAKEAWAYS

Targets are prioritised along structural corridors



HILLGROVE
RESOURCESNEAR MINE EXPLORATION PROJECTS
MAGMATIC TARGET?



1.8 kms SE of Process Plant

Coincident MT Conductivity Magnetic RTP High Geochem Cu – Au

AMT/MT conductivity image

Further work to define depth to target and scale

KEY TAKEAWAYS

Large deep-seated conductivity target focuses exploration activities



MT Line

Magnetics - RTP



3. KANMANTOO MINE – WHAT WE HAVE LEARNED

UNDERSTANDING THE EXPOSED GEOLOGY TO UNLOCK THE OPPORTUNITIES UNDER-COVER



HILLGROVE KANMANTOO RESOURCES MAGMATIC ACTIVITY IS EVIDENT DURING OROGEN




Early igneous activity within the pit are alkali feldspar granite dykes

These are pre-mineralisation – U-Pb age dating of monazite 500.5 +/- 4.6 Ma (Uni Adelaide – Dr R. Lilly)

Dykes of highly chloritized Albite, K-feldspar, biotite, quartz

To put into a regional context – the Delamerian orogeny extends from 515 to 490 Ma



KEY TAKEAWAYS

Magmatic activity is evident during Delamerian Orogen and pre-mineralisation



HILLGROVE
RESOURCESKANMANTOO
MAGMATIC ACTIVITY HAS CONTINUED THROUGH OROGEN TIME




Undeformed alkali feldspar dykes at the mine site are overprinted with Cu & Fe sulphides

Monazite age dating = 483 +/- 2.4 Ma Uni Adelaide – Dr R. Lilly

These dykes are syenites, monzonites to granodiorites and are Cu mineralised

Post main Cu-Ag mineralising event

Post Orogenic deformation



KEY TAKEAWAYS

Continuing magmatic activity, with sulphides, is evident post orogenic deformation





Dating of the main copper-gold lodes shows

492 +/- 7 Ma – Wilson, 2009 (Monazite in garnet, within main mineralisation)

Magmatic activity is therefore pre and post mineralisation

And the undeformed post mineralisation felsic dykes are also Cu-Au bearing

Such mineralisation has not been recognised before and is now a new exploration model for South East South Australia



Cu-Au ore from Kanmantoo

KEY TAKEAWAYS

Mineralisation is late Cambrian and related to extensional tectonics and magmatism



HILLGROVE DELAMERIAN OROGEN RESOURCES ANDEAN TYPE?

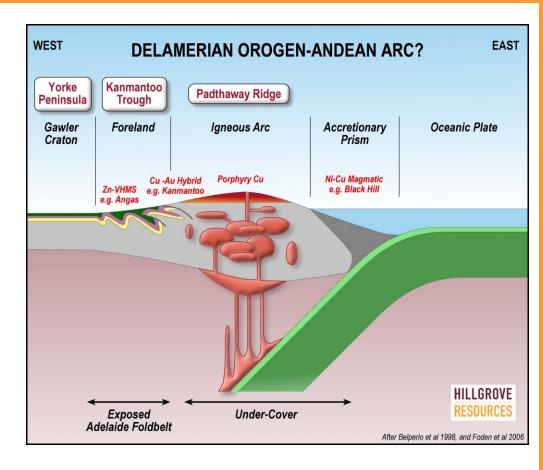


Here is an interpretation of the Delamerian Orogen in southeast South Australia (after Belperio et al, 1998 and Foden et al, 2006)

Kanmantoo is located in the rift basin – the Kanmantoo Trough

And the Kanappa – Mt Rhine projects are located at the margin of the Magmatic Arc and the Kanmantoo Trough

The Delamerian orogen is interpreted to continue through western Victoria (Stavely Belt) and to Western Tasmania (Mt Lyell, Henty et al)



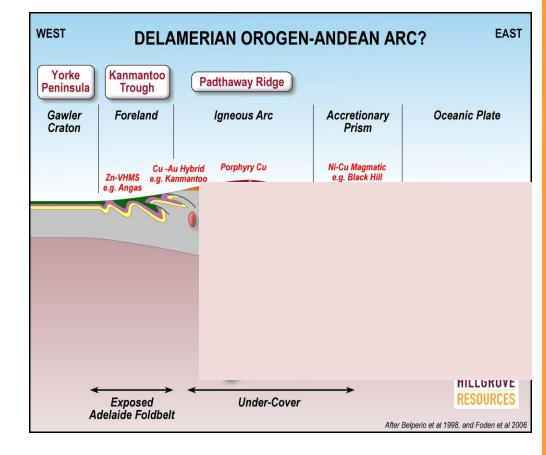


HILLGROVE DELAMERIAN OROGEN ANDEAN TYPE? UNDER COVER



For the Delamerian orogen in south-east South Australia

Most of the prospective stratigraphy and magmatism is hidden under the cover of the Murray Valley sediments and associated plains.







SOUTH

4. EXPLORATION IN THE REGION

UNDERSTANDING THE EXPOSED GEOLOGY TO UNLOCK THE OPPORTUNITIES UNDER-COVER



HILLGROVE
RESOURCESDELAMERIAN OROGEN AT KANMANTOO
A COPPER GOLD ENRICHED PROVINCE

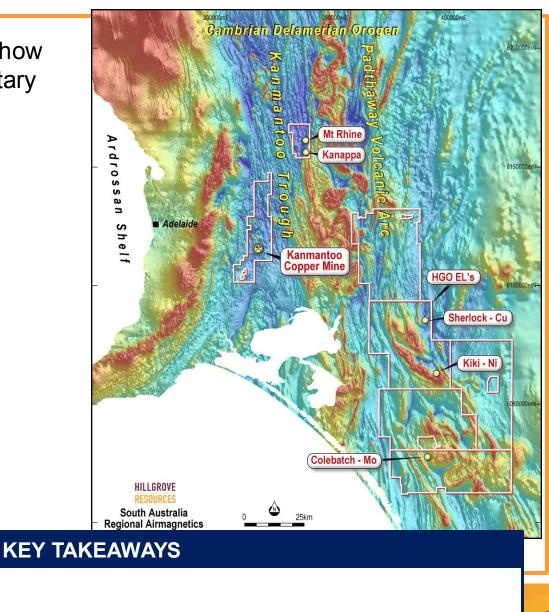


The regional magnetics clearly show the Kanmantoo Trough sedimentary basin and the magmatic arc (Padthaway Ridge) to the east

Significant projects for Hillgrove within the Delamerian Orogen include

Kanmantoo Cu - Au

Kanappa Cu - Au Mt Rhine Cu – Au

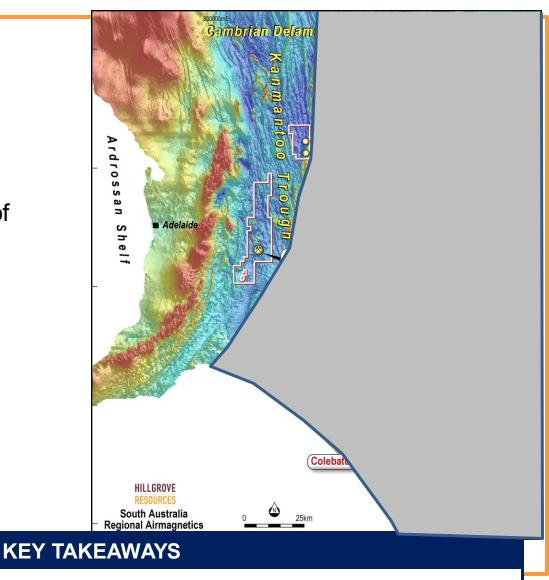


Voluminous magmatic activity

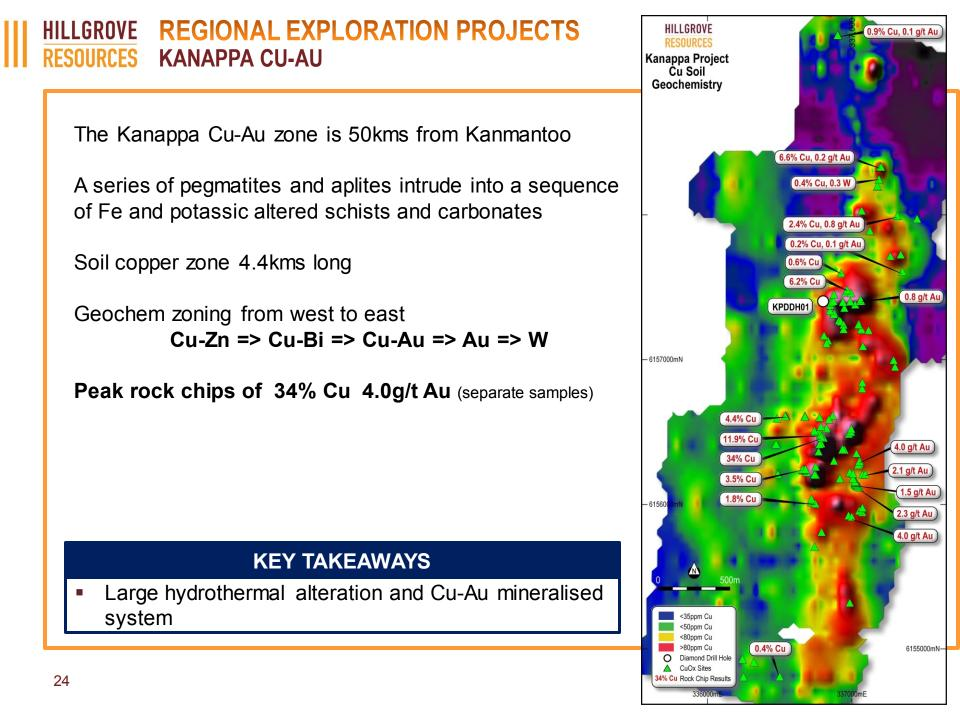
HILLGROVE DELAMERIAN OROGEN AT KANMANTOO RESOURCES A COPPER GOLD ENRICHED PROVINCE



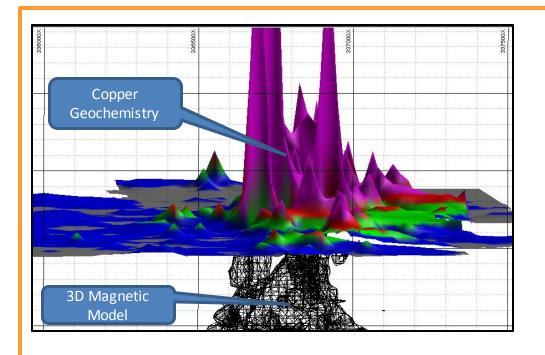
And then there is the portion of the Magmatic Arc that is now covered by the Murray Valley sediments



Voluminous magmatic activity under cover



HILLGROVE
RESOURCESREGIONAL EXPLORATION PROJECTS
KANAPPA – ISOMETRIC VIEW OF COPPER GEOCHEMISTRY & MAGS





Currently being drilled – results expected next month

KEY TAKEAWAYS

- Magnetic anomalism is strong and not related to rock types, implying it is alteration related
- Best magnetic zones are correlated with the best geochemistry over 2km strike length



HILLGROVE REGIONAL EXPLORATION PROJECTS MT RHINE CU-AU



The Mt Rhine copper-gold zone is 10kms from Kanappa

Soil copper zone 1.7kms long

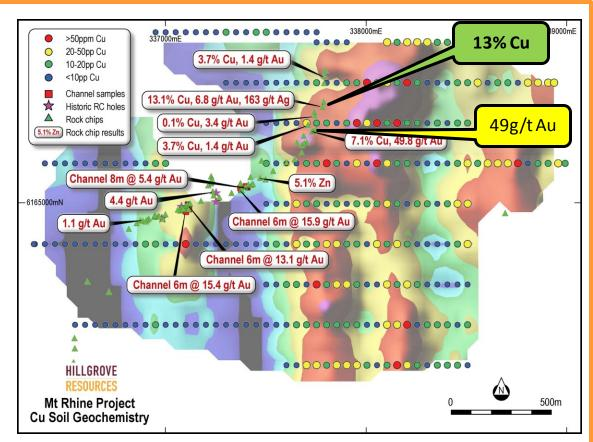
Peak rock chips of 13% Cu

49.8g/t Au (separate samples)

Peak Channel Sampling of 6m @ 15.9g/t Au

Much higher gold tenor cf Kanappa

Also completed soils, mags, IP



KEY TAKEAWAYS

- Large scale alteration system with
- Zone of Cu, IP and magnetic anomalism over 1.7kms long and 500m wide



HILLGROVE UNCOVERING A NEW CU-AU PROVINCE MOVING FORWARD



COMPETITIVE ADVANTAGE

- Fully owned Process Plant and permitted Tailings Facility
- Fully owned Pit as
 - Pseudo-decline or
 - Pumped Hydro Scheme
- Cu-Au endowed tenements with access rights

GROWTH COPPER-GOLD PROJECTS

- Kanmantoo underground access is now permitted
- Kanmantoo near mine projects under evaluation for Underground opportunities
- Kanappa Cu-Au 2km long zone currently being drilled
- Evaluation of Magmatic Cu-Au systems

USING SCIENCE TO WORK FROM KNOWN TO THE UNKNOWN

Kanmantoo is located within a significant copper-gold province Which is being systematically uncovered by Hillgrove Resources

